Photographic Simulation Package

Proposed Wireless Telecommunications Facility:

VT-MA-3155D Sturbridge MA 92 Stallion Hill Road Sturbridge, MA 01566

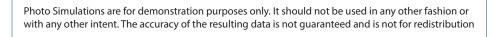
- Balloon Test Conducted 12/16/23
- Proposed new 130ft AGL antenna structure

Package prepared by:

Virtual Site Simulations, LLC 24 Salt Pond Road Suite C3 South Kingstown, Rhode Island 02879

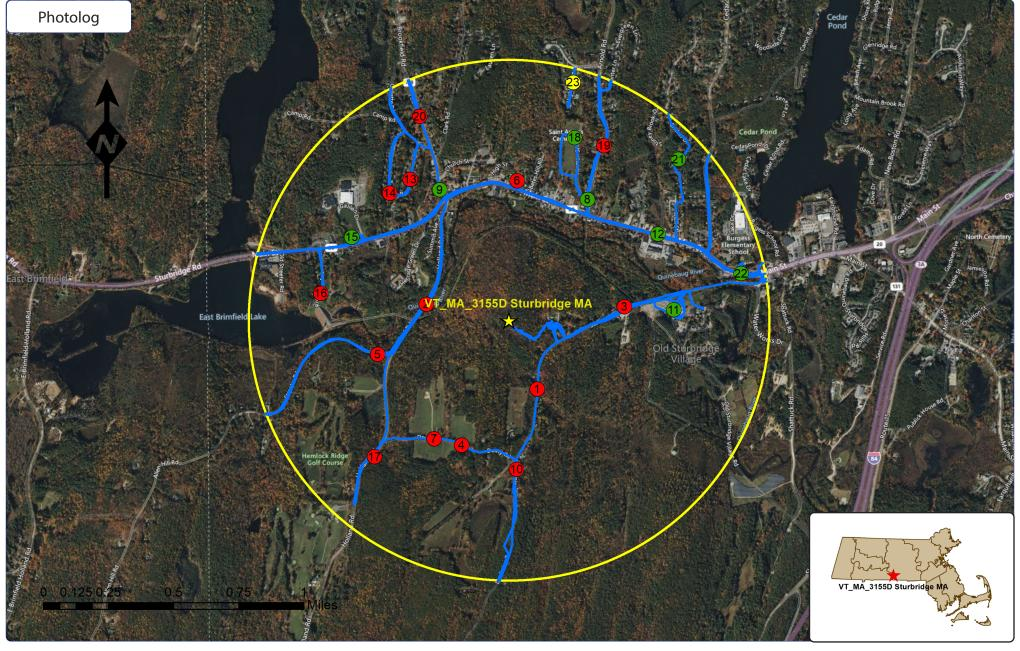
www.VirtualSiteSimulations.com www.ThinkVSSFirst.com











Wireless Telecommunications Facility:

VT-MA-3155D Sturbridge MA 92 Stallion Hill Road Sturbridge, MA 01566

Legend:



Photo location -Balloon visible
- Year Round Visibility
Photo location -Balloon visible
- Obscured Visibility
Photo location -Balloon NOT visible


Photo Simulations are for demonstration purposes only. It should not be used in any other fashion or with any other intent. The accuracy of the resulting data is not guaranteed and is not for redistribution

































Photo #Approximate LocationGps CoordinatesDistance to siteOrientationBearing to siteVisibility6Main St42.11638-72.111730.54 MilesNorth184Not Visible







Photo #Approximate LocationGps CoordinatesDistance to siteOrientationBearing to siteVisibility7Douty Rd42.10206-72.118070.54 MilesSouth-West33Not Visible







Photo #Approximate LocationGps CoordinatesDistance to siteOrientationBearing to siteVisibility8Arnold Rd42.11531-72.106470.55 MilesNorth-East213Year Round







Photo #Approximate LocationGps CoordinatesDistance to siteOrientationBearing to siteVisibility8Arnold Rd42.11531-72.106470.55 MilesNorth-East213Year Round







Photo # Approximate Location Gps Coordinates Distance to site Orientation Bearing to site Visibility

9 Brookfield Rd 42.11591 -72.11751 0.57 Miles North-West 153 Year Round







Photo # Approximate Location Gps Coordinates Distance to site Orientation Bearing to site Visibility

9 Brookfield Rd 42.11591 -72.11751 0.57 Miles North-West 153 Year Round







Photo #Approximate LocationGps CoordinatesDistance to siteOrientationBearing to siteVisibility10Leadmine Rd42.10033-72.111930.57 MilesSouth358Not Visible







Photo #Approximate LocationGps CoordinatesDistance to siteOrientationBearing to siteVisibility11Old Sturbridge Village Rd42.10914-72.100080.63 MilesEast267Year Round







Photo #Approximate LocationGps CoordinatesDistance to siteOrientationBearing to siteVisibility11Old Sturbridge Village Rd42.10914-72.100080.63 MilesEast267Year Round







Photo #Approximate LocationGps CoordinatesDistance to siteOrientationBearing to siteVisibility12Main St42.11335-72.101220.66 MilesNorth-East240Year Round


















Photo #Approximate LocationGps CoordinatesDistance to siteOrientationBearing to siteVisibility14Tannery Rd42.11575-72.121250.67 MilesNorth-West137Not Visible



























Photo #Approximate LocationGps CoordinatesDistance to siteOrientationBearing to siteVisibility18Arnold Rd42.11876-72.10740.75 MilesNorth200Year Round









Photo #Approximate LocationGps CoordinatesDistance to siteOrientationBearing to siteVisibility18Arnold Rd42.11876-72.10740.75 MilesNorth200Year Round

















VSS





VSS Your Visual Data Bartage





VSS





Photo #Approximate LocationGps CoordinatesDistance to siteOrientationBearing to siteVisibility22Main St42.11113-72.095030.91 MilesEast259Year Round







Photo #Approximate LocationGps CoordinatesDistance to siteOrientationBearing to siteVisibility23Highland Ln42.12183-72.107490.95 MilesNorth195Obscured







Photo #Approximate LocationGps CoordinatesDistance to siteOrientationBearing to siteVisibility23Highland Ln42.12183-72.107490.95 MilesNorth195Obscured



