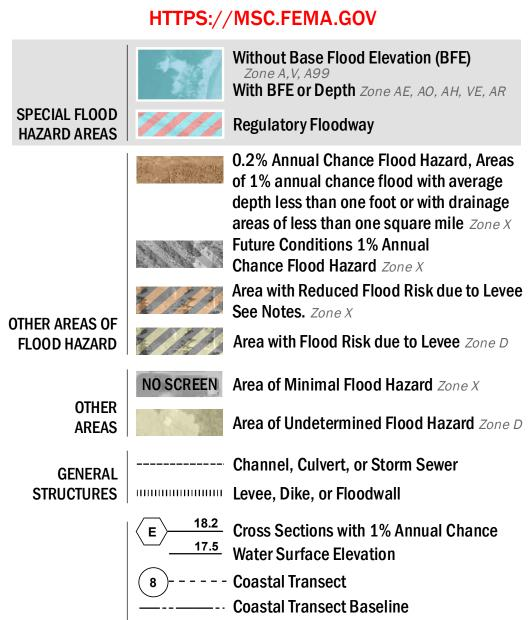


SEE FIS REPORT FOR DETAILED LEGEND AND INDEX MAP FOR FIRM PANEL LAYOUT THE INFORMATION DEPICTED ON THIS MAP AND SUPPORTING DOCUMENTATION ARE ALSO AVAILABLE IN DIGITAL FORMAT AT



---------- Profile Baseline

OTHER

FEATURES

- Hydrographic Feature

Jurisdiction Boundary

Base Flood Elevation Line (BFE)


Limit of Study

For information and questions about this Flood Insurance Rate Map (FIRM), available products associated with this FIRM, including historic versions, the current map date for each FIRM panel, how to order products, or the National Flood Insurance Program (NFIP) in general, please call the FEMA Mapping and Insurance eXchange at 1-877-FEMA-MAP (1-877-336-2627) or visit the FEMA Flood Map Service Center website at msc.fema.gov. Available products may include previously issued Letters of Map Change, a Flood Insurance Study Report, and/or digital versions of this map. Many of these products can be ordered or obtained directly from the website.

Communities annexing land on adjacent FIRM panels must obtain a current copy of the adjacent panel as well as the current FIRM Index. These may be ordered directly from the Flood Map Service Center at the number listed

For community and countywide map dates refer to the Flood Insurance Study Report for this jurisdiction. To determine if flood insurance is available in this community, contact your Insurance agent or call the National Flood Insurance Program at 1-800-638-6620.

Base map information shown on this FIRM was derived from digital orthophotography provided by the NAIP. The imagery was flown in 2018 and was produced at 0.6 meter resolution.



PANEL LOCATOR

Worcester County 0754* 0758*		0757	0780	
		0759		
0762	0766	0767	0786	0787
0764	0768	0769	0788	0789
0927	0931	0932	0951	0952

Insurance Program FLOOD INSURANCE RATE MAP **Panel Contains:**

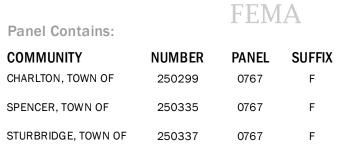
Flood

National

FEMA

WORCESTER COUNTY, MASSACHUSETTS PANEL 767 OF 1075

NATIONAL FLOOD INSURANCE PROGRAM



PRELIMINARY 07/17/2020

> **VERSION NUMBER** 2.6.3.6 **MAP NUMBER** 25027C0767F MAP REVISED